Contamination Management Plan Central Precinct Development Phase

Prepared for

Maryland Development Company

Private Road Off Forrester Road St Marys 2760

JULY 2008



Project Director:

Sitter

Seth Molinari Senior Principal URS Australia Pty Ltd Level 3, 116 Miller Street

North Sydney, NSW 2060 Australia

Tel: 61 2 8925 5500 Fax: 61 2 8925 5555

Author:

David Smith

Principal

Date:

7th July 2008

Reference:

4321 7287

Status:

Final

Contents

(Glos	sary of Abbreviations and Terms	ii
1	Intro	oduction	1-1
,	1.1	General Introduction	1-1
	1.2	Introduction to the Contamination Management Plan	1-4
	1.3	Contamination Management Plan Objectives	1-5
2	Con	tamination Management Plan	2-1
,	2.1	Potential Chemical Contamination	2-1
		Extensive Contamination	2-2
2	2.2	Potential Explosive Ordnance Materials	2-2
		Further Explosive Ordnance Surveys	2-3
	2.3	Temporary Stockpiling of Materials	2-4
2	2.4	Contaminated Management Plan Flowchart	2-4
3	Sun	nmary of Roles & Responsibilities	3-1
4 1	Limi	itations	4-1
FIGUI	RES		
Figure		Aerial photograph of the St Marys Property	1-1
Figure		Central Precinct (with other developable areas)	
Figure		Contamination Management Process	
1 iguit	5	Contamination Management 1 1000ss	2-4

APPENDICES

Appendix A Site Audit Statements



Glossary of Abbreviations and Terms

Abbreviation	Term	Definition
Ammunition	Ammunition	A device charged with explosives, propellants, pyrotechnics, initiating composition, or nuclear, biological or chemical material for use in connection with defence or offence including demolitions. Certain ammunition can be used for training, ceremonial or other non-operational purposes.
Category A	Category A ordnance items	An item clearly of a military nature and which might readily be recognised by a member of the public as such (e.g. in effect complete in appearance as a projectile of 20 mm calibre or greater, hand grenade, mortar, bomb, etc) and containing explosive filling, but excluding small arms ammunition.
Category B	Category B ordnance items -	An item clearly of a military nature and which might readily be recognised by a member of the public as such (e.g. in effect complete in appearance as a projectile of 20 mm calibre or greater, hand grenade, mortar, bomb, etc) and not containing explosive filling, but excluding small arms ammunition.
CMP (2003)	Contamination Management Plan for the Eastern Precinct	The Contamination Management Plan prepared in 2003 and submitted to Blacktown City Council and other authorities as required by the Site Audit Statements issued in the Stage 2 Decontamination Audit of ADI St Marys Munitions Factory, dated 7 th June 1999.
CMP	Contamination Management Plan	A Contamination Management Plan issued in support of a Precinct Plan.
DPP	Dunheved Precinct Plan	The Dunheved Precinct Plans set out the future pattern of development for the Dunheved Precinct. The Plan was adopted by Penrith City Council on 11 December 2006 and by Blacktown City Council on 12 January 2007.
DUXOP	Defence Unexploded Ordnance Panel	The panel of contractors and consultants from whom the Department of Defence selects members for UXO related tasks.



Contents

Abbreviation	Term	Definition
EPP	Eastern Precinct Plan	The Eastern Precinct Plan sets out the future pattern of development for the Eastern Precinct. The Plan was adopted by Blacktown City Council on 4 February 2004.
Induction	Site Specific Induction	Section 8(2) of the OHS Act requires employers to ensure that persons other than their workers are not exposed to risks while in the employer's workplace. These persons include contractors, customers and visitors. If there are significant risks in the workplace, there may be a need for site induction training and procedures for managing people while on the premises. ¹
Property	Property	The whole of the landholding by St Marys Land Limited and which is sometimes called the St Marys Property for the purposes of its rezoning and redevelopment.
Site	Site	The subject area, where potential contamination has been found.
UXO	Unexploded Ordnance	Explosive ordnance that has been primed, fused, armed or otherwise prepared for action and which has been fired, dropped, launched, projected or placed in such a manner as to constitute a hazard to operations, installations, personnel or material but remains unexploded either by malfunction or design or for any cause. UXO includes items of military ammunition or explosives removed from their original restingplace for any reason, including souveniring.

¹ "http://www.workcover.nsw.gov.au/Employers/LegalResponsibility/default.htm" WorkCover's webpage on 18th September 2006.





1.1 General Introduction

The former Australian Defence Industries (ADI) Property (the Property) at St Marys was endorsed by the NSW Government for inclusion on the Urban Development Program in 1993. The Property was seen to present an opportunity to provide housing for Sydney's growing population within an environmentally sustainable framework.

The Property is located approximately 45km west of the Sydney CBD, 5km north-east of the Penrith City Centre and 12km west of the Blacktown City Centre. The main western railway is located approximately 2.5km south of the Property. The Great Western Highway is located another 1 km south and the M4 Motorway a further 1.5km south.

The Property has an area of 1,545ha, and stretches roughly 7 kilometres from east to west and nearly 3 kilometres from north to south, from Forrester Road, St Marys in the east to The Northern Road, Cranebrook in the west, and is bounded by Llandilo and Willmot in the north and Cambridge Gardens / Werrington County and the Dunheved Industrial Area in the south. Figure 1, following, illustrates the location of the Property.

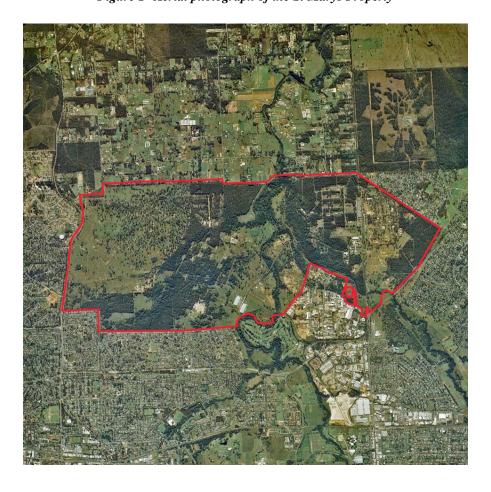


Figure 1 Aerial photograph of the St Marys Property



Given that the Property straddles the boundary between two local government areas (Blacktown and Penrith), the NSW Government decided that a regional environmental plan should be prepared covering development of the Property. Technical investigations into the environmental values and development capability of the land were commenced in 1994, and the Regional Environmental Plan for St Marys (Sydney Regional Environmental Plan No. 30 (SREP 30)) was gazetted in January, 2001. SREP 30 zoned the land for a combination of "urban", "employment", "regional open space", and "regional park" uses.

A package of documents was prepared to guide and control development comprising SREP 30 (maps and a written instrument) and an Environmental Planning Strategy (EPS) which sets out performance objectives and strategies to address key constraints associated with the Property, including: conservation, cultural heritage, water and soils, transport, urban form, energy and waste, human services, employment and land contamination.

In December 2002, a Deed of Agreement was entered into between the landowner and developers of the land (a Joint Venture comprising ComLand and Lend Lease Development) and the NSW Government setting out the developer's and State Government's responsibilities in providing services and infrastructure.

SREP 30 identified six development "precincts" (known as the Western Precinct, Central Precinct, North and South Dunheved Precincts, Ropes Creek Precinct and Eastern Precinct) within the Property.

SREP 30 requires that a Precinct Plan, addressing the issues in SREP 30 and the EPS (including preparation of management plans for a range of key issues), be adopted by Council prior to any development taking place.

In March 2002, the Commonwealth Government advised that those areas of the Property listed on the Register of the National Estate should be excluded from urban development. This had the effect of changing the boundaries of the areas to be set aside for conservation. SREP 30 was subsequently amended in April 2006 to reflect these boundary changes. The precincts available for development are shown in Figure 2 below.





Figure 2 Central Precinct (with other developable areas)

On 29 September 2006, the Minister for Planning declared the Central Precinct a Release Area, paving the way for the preparation of a Precinct Plan for this area. The Central Precinct, the subject of this CMP, occupies an area of approximately 133 hectares. There is a draft amendment to SREP 30 currently being prepared under which the Employment zone in the Central Precinct is proposed to increase from 3.4 ha to 38.4 hectare.

A Precinct Plan for the Eastern Precinct (EPP) was adopted by Blacktown City Council (BCC) on 4 February 2004. The EPP incorporated a Contamination Management Plan (CMP) prepared by URS in 2003, and other management plans, and an accompanying Development Control Strategy (DCS). The Dunheved Precinct Plans have since been adopted by Penrith City Council and Blacktown City Council

Since completion of the CMP (2003), development of the Eastern Precinct Release Area has progressed and additional site investigations have been completed as required by Site Audit Statements. .

In addition, the Department of Environment and Conservation (DEC) (incorporating the NSW Environment Protection Authority and now known as the NSW Department of Environment and Climate Change (DECC)) has provided advice to Site Auditors that "auditors should be able to rely on expert opinion [Department of Defence Unexploded Ordnance panel (DUXOP) consultants] to form a view about site suitability" when assessing a site for munitions contamination. Further deliberations by the DEC and Site Auditors have determined that the presence of munitions items on a site is not likely to be within the ambit purview of a Site Auditor accredited under the Contaminated Land Management Act

(1997) – but rather a suitably qualified expert in procedures for the location, handling and disposal of munitions items. Such experts can be found in, but are not limited to, the DUXOP.

Notwithstanding this change in process, the 1999 Site Audit Statements for the St Marys property have addressed the issue of potential UXO contamination.

Bulk earthworks commenced in the Eastern Precinct on 8 December 2004. Development applications for the construction of the Ropes Creek Bridge and the Southern Entry Road into the site have been submitted to BCC and Penrith City Council.

Subsequently, CMPs have been prepared by URS for the North and South Dunheved Precincts (2004), Ropes Creek and Eastern Precincts (2006) and the Eastern Regional Park (2006).

This CMP (Central Precinct Contamination Management Plan) has been prepared to support the lodgement of the Central Precinct Plan and takes into account current site knowledge including and DECC guidance relating to the reliance on specialist consultants for use in the development phase prior to sub-division.

1.2 Introduction to the Contamination Management Plan

The Central Precinct was the subject of extensive investigation during the 1990s. The investigation work was undertaken with the full involvement of the EPA and subsequently an independent NSW EPA accredited Site Auditor who produced and issued Site Audit Statements for the whole of the St Marys Property (*Stage 2 Decontamination Audit of ADI St Marys Munitions Factory*, dated 7 June 1999).

The investigation and remediation programme for the Property commenced in 1990, with the objective of assessing the nature, degree of chemical contamination and remediating to a level suitable for redevelopment for a variety of land uses including residential. For the purposes of the remediation and validation, the Property was divided into nine sectors. The Central Precinct covers part of the following sectors as follows:

- Southern West Sector Covered by SASs CHK001/1 and CHK001/6.
- Central West Sector Covered by SASs CHK001/1, CHK001/6 and CHK001/7.
- North Western Sector Covered by SASs CHK001/1, CHK001/6 and CHK001/7.

The information presented in the remediation and validation reports for these sectors has been considered, along with other relevant information for the Property, to develop this CMP (Central Precinct).

The majority of the Central Precinct was assessed by the Site Auditor to pose a negligible risk to the public or the environment with regard to chemical contamination and/or explosive ordnance (See SASs as listed above in Appendix A). Conditions on the SASs required investigation and assessment of areas underlying roadways which had not been investigated at the date of the SASs.



1.3 Contamination Management Plan Objectives

The objective of this CMP is to provide a framework for identifying and addressing any discovery of chemical contamination or potentially explosive ordnance so as to ensure a safe working environment for workers during development and to avoid unacceptable impact on the natural environment.

Unexpected finds may occur in areas which, although searched extensively, contain remnant materials which were obscured by the local topography, the type of surface cover (e.g. building) or at a depth preventing detection. The Site Auditor considered that, while explosive ordnance may be uncovered during earthworks, it is unlikely that these will present an unacceptable risk provided appropriate procedures for the safe handling and disposal of such material are adopted.

The successful implementation of the CMP requires the appropriate briefing and Site Specific OHS Induction of Site Operatives who may uncover potential chemical contamination (including potential asbestos containing materials) and/or explosive ordnance. It is proposed this briefing will include the review of this CMP and the associated flow chart (Figure 3 on p2-4).

This CMP describes reporting procedures and lines of responsibility (See Section 3). These experts should include those with detailed knowledge of the remediation which has been undertaken at the Property and details on the location of, and access to, the supporting documents related to the assessment and remediation of the Central Precinct.

The Property has been remediated, audited and declared suitable for its intended land uses, and remnant contamination, if present, is most likely to be discovered during the development earthworks which will occur prior to subdivision.

The approaches included in this CMP are intended for use only during the site preparation phase of development, during which structures may be demolished and disposed of, land levels may be altered and redundant infrastructure is removed and new infrastructure is installed.

Subsequent plans, if required, will be administered through the relevant local government authority.



The operation of the CMP is described in the attached flow-chart (Figure 3).

The objective of the CMP is to provide clear guidance on the safe and appropriate actions in the event of encountering potential chemical or explosive ordnance contamination during site development works. Where such material is uncovered the CMP prescribes the quarantining of the relevant area of concern, allowing other site works to proceed unhindered, while the area of concern is assessed and, if necessary, remediated and validated.

Where required, reference should be made to the extensive library of documents containing information on the historic assessment and remediation of the site. This library provides a valuable source of information which can be drawn on to provide support for development of remedial and/or assessment approaches.

Two classes of potential contamination are discussed separately below: chemical (including potential asbestos containing materials) and ordnance.

2.1 Potential Chemical Contamination

Potential chemical contamination may be indicated in the field by:

- Discoloured soils:
- Odorous soils;
- Potentially asbestos containing sheeting, fragments or insulation materials; or
- The presence of other foreign materials, such as drums, waste dumps or building rubble which could be a source of contamination.

If the Site Manager considers material to be potential chemical contamination the area will be quarantined and a suitably qualified Environmental Consultant will be contacted. The Environmental Consultant will be responsible for assessing the findings, taking samples to characterise and delineate the extent of the potential contamination and defining appropriate remedial actions, if required.

Suspected asbestos containing materials should be managed in accordance with relevant WorkCover requirements and a site specific Asbestos Management Plan.

If deemed necessary by the Environmental Consultant, the contamination will be removed for disposal at a suitably licensed facility in accordance with *Waste Classification Guidelines* (NSW DECC, April 2008). The resultant excavation will be validated by the Environmental Consultant and a report on the remediation and subsequent validation will be completed and, if appropriate, be reviewed and approved by an independent NSW EPA accredited Site Auditor. The quarantine barriers can be removed and the earthworks continued upon receipt of advice from the Environmental Consultant, issue of an SAS, or preliminary advice from the Site Auditor.



If the area is determined by the Environmental Consultant to not be contaminated or the analyses meet the relevant site validation criteria, the Environmental Consultant should notify the Site Manager that the quarantine restrictions on the area can be lifted and the works in that area may resume. The Environmental Consultant will prepare a report on the investigation and the conclusions drawn.

Extensive Contamination

In the event that assessment by the Environmental Consultant identifies that the contamination is extensive² in its lateral and/or vertical extent, then the Environmental Consultant will prepare a sampling and analysis plan to delineate the contamination and assess the extent of any remediation required. The sampling and analysis plan must be reviewed by the independent Site Auditor, who would be engaged to review the works and issue a new SAS, on successful completion of the works.

2.2 **Potential Explosive Ordnance Materials**

Potential explosive ordnance material may be indicated in the field by:

- Munitions shells:
- Flares:
- Ammunition packaging;
- Grenade components; or
- Metal debris not identifiable as non-munitions or of uncertain origin.

Should potential ordnance material be uncovered, the earthworks will cease immediately and the Site Manager informed. The area should be quarantined, by means of some appropriate barrier to prevent access to the area to protect the workforce from potential injury.

The Site Manager will make a preliminary assessment of the find and determine whether it is some miscellaneous debris, a fragment of ordnance or a potentially explosive device.

Where the Site Manager can identify the item as non-ordnance debris or a minor harmless fragment of ordnance debris, the material should be removed from the excavation and disposed of appropriately.

Where it is considered to be a potentially explosive device, the Site Manager shall contact an appropriately qualified Ordnance Contractor, to assess the item and the area.

Should the Ordnance Contractor consider the object(s) to be non-ordnance or harmless fragments of ordnance, the object(s) can be removed and disposed of appropriately. The quarantine restrictions can be lifted and the earthworks continued.

² When the area is sufficiently large to warrant audit of the remediation and issue of a replacement Site Audit Statement, the Environmental Consultant will advise when to engage an Auditor reflecting contemporary industry practise. Less than 1000 m² would not immediately qualify.





If the Ordnance Contractor identifies the object(s) as potential explosive ordnance, the Ordnance Contractor shall inform the Site Manager, and arrange disposal.

Based on the nature of find, it may be recommended that a geophysical survey of the area be undertaken to establish whether the item was an individual piece, one of a number of pieces or a disposal pit. The survey would be undertaken by the Ordnance Contractor using appropriate equipment. Further surveys are mandatory if the explosive ordnance is considered a Category A item or more than three readily identifiable Category B items are found at one location.

- Category A An item clearly of a military nature and which might readily be recognized by a member of the public as such (e.g. in effect complete in appearance as a projectile of 20 mm calibre or greater, hand grenade, mortar, bomb, etc) and containing explosive filling, but excluding small arms ammunition.
- Category B An item clearly of a military nature and which might readily be recognized by a member of the public as such (e.g. in effect complete in appearance as a projectile of 20 mm calibre or greater, hand grenade, mortar, bomb, etc) and not containing explosive filling, but excluding small arms ammunition.

This is in accordance with the validation procedures for the earlier site assessments, remediation and audit, and maintains the same level of confidence for the whole Property.

The Ordnance Contractor will prepare a report on the investigations undertaken, remediation works undertaken and validation surveys completed. Subject to review of the Ordnance Contractor's report by a suitably qualified consultant, the quarantine restrictions on the area can be removed and the earthworks resumed. The Site Auditor will be provided with a copy of the Clearance Report for the area issued by the Ordnance Consultant.

Further Explosive Ordnance Surveys

Any additional ordnance surveys should be designed to characterise the extent and character of the ordnance contamination and then (or concurrently) to remove the contaminant so that the area is safe for the development activities to resume. These surveys should be undertaken by an Ordnance Contractor, with the objective of characterising and delineating the extent of the explosive ordnance contamination. Such surveys may, as appropriate, utilise magnetic, electromagnetic or other diagnostic techniques.

In the event that further explosive ordnance is discovered the search area may need to be extended to ensure a suitable buffer zone is searched. A remediation and sampling strategy for the area is to be developed in consultation with the Ordnance Consultant.

All additional finds should be logged and disposed of appropriately. Once the investigation is complete a report on the scope of the investigation, remedial work and results should be produced by the Ordnance Contractor, approved by the Ordnance Consultant and provided to the independent Site Auditor. The quarantine restrictions on the area can be removed and the earthworks resumed.



2.3 Temporary Stockpiling of Materials

Earthworks in the development phase are likely to, temporarily, generate excess material which may be stockpiled for re-use. Unless some event or observation indicates that the material excavated and placed into the stockpile is potentially contaminated, no particular treatment is required other than normal dust suppression, and erosion controls in accordance with relevant Council requirements.

If assessment by the Environmental Consultant or the Ordnance Contractor identifies contamination that is extensive in its lateral and/or vertical extent, or a stockpile is observed to be contaminated, then the Environmental Consultant will prepare a sampling and analysis or survey plan to delineate the contamination and assess the extent of remediation required. The sampling and analysis plan or survey plan should, as appropriate, be reviewed by the Site Auditor or the Ordnance Consultant.

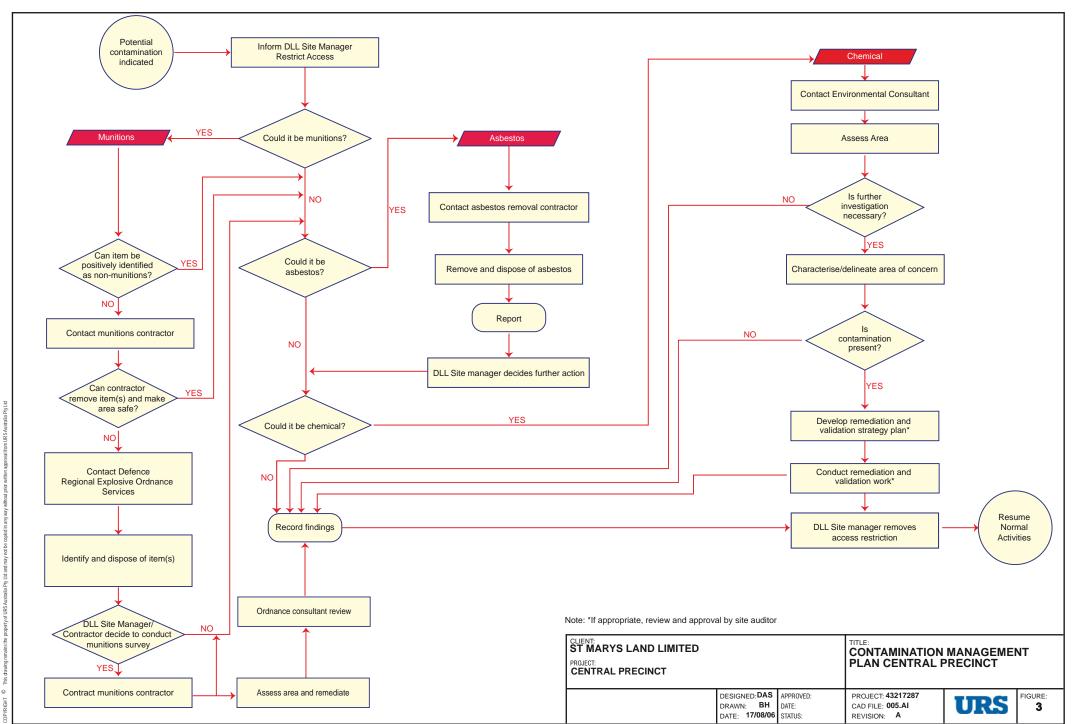
Subject to the agreement of the relevant Consultant, it may be possible to move and stockpile the affected material. Where temporary stockpiling is permitted such stockpiles shall be installed and maintained to eliminate risk to workers and other people due to exposure to contaminants in dust or vapours and risk to the environment as a result of silt or contamination of stormwater.

Validation sampling or surveying of the contaminated area or stockpile would be required before earthworks continue in that area.

2.4 Contaminated Management Plan Flowchart

Figure 3, following, describes the decision processes in the implementation of this CMP





The key roles³ and responsibilities with respect to this CMP are as follows:

Title	Role
Asbestos Consultant	Responsible for reviewing the assessment of areas contaminated by potential asbestos containing materials. The Asbestos Consultant will provide a brief report which certifies the subject area is free of asbestos and suitable for residential development.
Asbestos or Environmental Contractor	Responsible for removal or treatment of contaminated material in accordance with this procedure and direction by the Environmental Consultant and the Site Manager.
Environmental Consultant	Once called to the site, the Environmental Consultant will be responsible for assessing the potential chemical contamination find, undertaking any necessary sampling and delineation, if required, developing a remedial scope and validating remediation to render the site suitable for residential development. The Environmental Consultant may, as appropriate, have expertise in environmental assessment and/or asbestos assessment. All findings and conclusions will be reported, as appropriate, to the satisfaction of the Site Manager and/or the Site Auditor or asbestos consultant if a Site Audit is not required.
Site Manager:	Responsible for the preliminary assessment of potential contamination and/or ordnance materials discovered and assessing whether further action is required. The Site Manager is responsible for ensuring the induction of Site Operatives, assessing the adequacy of quarantine measures and contacting the relevant Consultant and/or Ordnance Contractors and Site Auditor where appropriate. Once an area is declared free of the contamination, the Site Manager's role will be to remove the quarantine and allow site works to proceed.
Ordnance Consultant	Responsible for reviewing the survey and assessment of areas contaminated by suspected ordnance which is undertaken either as a consequence of discovery of suspect materials or as a requirement of the Site Audit Statements. The Ordnance Consultant, who will be independent of the Ordnance Contractor and be a member of DUXOP, will, when satisfied with information provided by the Ordnance Contractor, provide a letter which confirms the site is suitable for recommencement of development activities.



³ Contact details are updated as required and can be seen in Appendix A.

Title	Role
Ordnance Contractor	Once called to the site, the Ordnance Contractor will be responsible for assessing the ordnance find, undertaking any surveying sampling and delineation, developing any necessary remedial scope and validating any remediation necessary to render the site suitable for residential development. The Ordnance Contractor shall complete a clearance report on each area investigated and/or remediated and provide a copy for review by the Ordnance Consultant. As necessary, the Ordnance Contractor will conduct surveys of the site and complete reports to validate the remediation of areas where ordnance is discovered for review by the Ordnance Consultant.
Site Auditor	Responsible for reviewing the remediation and assessment of areas contaminated by chemicals which is undertaken either as a consequence of discovery of suspect materials or as a requirement of the Site Audit Statements. The Site Auditor, who will be independent of the Environmental Consultant and accredited by the NSW EPA, will then, when satisfied by the information provided and relying on clearance reports provided by the Ordnance Consultant, issue further Site Audit Statements which certify the site is suitable for residential development.
Site Operatives:	During the works, the Site Operative will be vigilant for potential contamination and/or ordnance. Where potential contamination and/or ordnance is identified, Site Operatives will quarantine the area and inform the Site Manager

Limitations SECTION 4

URS Australia Pty Ltd (URS) has prepared this report for the use of Maryland Development Company in accordance with the usual care and thoroughness of the consulting profession. It is based on generally accepted practices and standards at the time it was prepared. No other warranty, expressed or implied, is made as to the professional advice included in this report. It is prepared in accordance with the scope of work and for the purpose outlined in the Proposal dated 12 July 2007.

The methodology adopted and sources of information used by URS are outlined in this report. URS has made no independent verification of this information beyond the agreed scope of works and URS assumes no responsibility for any inaccuracies or omissions. No indications were found during our investigations that information contained in this report as provided to URS was false.

This report was prepared in the period up to 7th 2008 and is based on the information reviewed at the time of preparation. URS disclaims responsibility for any changes that may have occurred after this time.

This report should be read in full. No responsibility is accepted for use of any part of this report in any other context or for any other purpose or by third parties. This report does not purport to give legal vice. Legal advice can only be given by qualified legal practitioners.

Appendix A SITE AUDIT STATEMENTS



NSW Environment Protection Authority SITE AUDIT STATEMENT (SAS)

Site Audit Statement No.: CHK001/1

Site Auditor (accredited under NSW Contaminated Land Management Act 1997):

Name: Christopher H Kidd

Company: HLA-Envirosciences Pty Limited

Address: 55-65 Grandview Street, Pymble, NSW

Postcode: 2076

Phone: (02) 9988 4422

Fax: (02) 9988 4441

Site Details

ADI St. Marys Property - excluding Eastern Sector, QEL, Site 6 and Site 23, buildings and

concrete stockpile.

Address: Forrester Road, St. Marys

Postcode: 2760

Lot and DP Number:

Lot 2 in DP803832

Lot 2 and 3 in DP223888 (part of)

Lot 3 in DP789196 Lot 3 in DP598653

(see attached map for excluded areas)

Local Government Area:

Penrith and Blacktown

Site Audit requested by:

Name: Mr P Newton

Company: Department of Urban Affairs and

Planning

Address:

Sydney Region West Level 8, Signature Tower 2-10 Wentworth Street

Parramatta NSW 2150

Phone: (02) 9895 7142 - Fax: (02) 9895 6270

Name of contact person (if different from above:

Consultancy(ies) who conducted the site investigation(s) and/or remediation:

ADI Limited

Chemical and Explosives Ordnance

Investigations, Remediation and Validation 1990 -

1999

Mackie Martin & Associates

Groundwater Investigations, 1991

Title(s) of Report(s) reviewed:

- 1. Historical Report St Marys Property, ADI Limited, 1996;
- Validation Report for the Western Sector, ADI St Marys Facility, ADI Limited November 1994;
- 3. Validation Report for the North Western Sector of the ADI St Marys Facility, Report No. 498800, ADI Limited 1995;
- Validation Report for the Southern Sector West of the ADI St Marys Property, Report No. 498810, ADI Limited 1996;



- 5. Validation Report for the Southern Sector East of the St Marys Property, Report No. 498810, ADI Limited 1996;
- Validation Report for the Northern Sector of the ADI St Marys Property, Report No. 498820, ADI Limited 1996;
- 7. Validation Report for the Cental Sector East of the ADI St Marys Property, Report No. 498840, ADI Limited 1997;
- 8. Validation Report for the Central Sector West of the ADI St Marys Property, Report No. 498840, ADI Limited 1996;
- 9. Validation Report for the North Eastern Sector of the ADI St Marys Property, Report No. 498850, ADI Limited 1996;
- QA/Verification Survey Results, ADI St Marys Property, Report No. PG980323da ADI Limited, 1999.

Other Information reviewed:

- Site Investigation Report of St Marys Facility Ammunition and Missiles Division, Volume 4 – Discussions and Conclusions, ADI, June 1991.
- 2. Remediation Action Plan for the Northern Sector, ADI St Marys Facility, Report No. 498820, ADI Limited 1996;
- 3. Remediation Action Plan for Central Eastern Sector, ADI St Marys Facility, Report No. 498840, ADI Limited 1996;
- 4. Remediation Action Plan for the Eastern Sector of the ADI St Marys Property, Report No. 498830, ADI Limited 1996;
- 5. Stage I Decontamination Audit, ADI St Marys CMPS&F, 1997.

Summary Site Audit Report Title:

Stage 2 Decontamination Audit Report for ADI Site, St Marys.

I have completed a site audit (as defined in the Contaminated Land Management Act 1997) and reviewed the reports and information referred to above with due regard to relevant laws and guidelines. I certify that the site (tick all appropriate boxes)

(a) is suitable for the following use(s):

- ✓ residential, including substantial vegetable garden and poultry;
- Tresidential, including substantial vegetable garden, excluding poultry;
- تعدير residential with accessible soil, including garden (minimal home grown produce معدير contributing less than 10% fruit and vegetable intake), excluding poultry;
- ✓ residential with minimal opportunity for soil access including units;
- ✓ daycare centre, preschool, primary school;
- ✓ secondary school;
- ✓ park, recreational open space, playing field;
- ✓ commercial/industrial use;
- Other

سيميدي



subject to

✓ Conditions

- 1. Excludes Eastern Sector, QEL, Site 6 and Site 23 which are covered by separate site audit statements, namely CHK001/2, CHK001/3, CHK001/4 and CHK001/5.
- 2. Excludes areas not yet investigated including the footprint of original buildings, car parks and roads, mainly around former Administration Centre Buildings CHK001/6) and the concrete stockpile in Central Sector West. (Stockpile CHK001/7)
- 3. An appropriate management plan, including procedures for the safe handling and disposal of any items of ordnance that may be found during earthworks, should be lodged prior to the commencement of development earthworks. This plan should be similar to the "Remnant Contamination Management Plan" submitted by ADI (see Appendix E of the Site Audit Report).

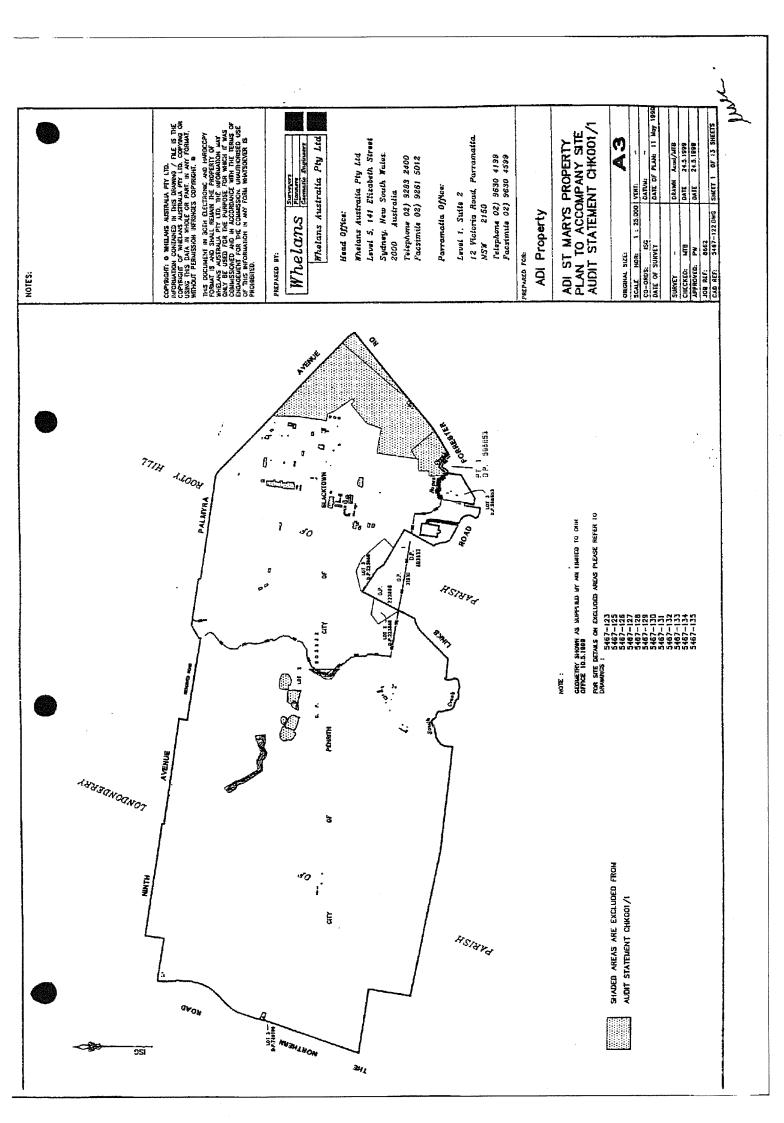
(b) is not suitable for any beneficial use due to risk of harm-from contamination	فنسلانه
(comments):	


I am accredited by the NSW Environment Protection Authority under the Contaminated Land Management Act, 1997 as a site auditor (Accreditation No. 9813).

I Certify that:

- (a) I have personally examined and am familiar with the information contained in this statement, including the reports and information referred to in this statement, and
- (b) this statement is to the best of my knowledge, true, accurate and complete, and
- (c) on the basis of my inquiries made to those individuals immediately responsible for making the reports, and obtaining the information, referred to in this statement, those reports and that information are, to the best of my knowledge, true, accurate and complete.

I am aware that there are penalties for wilfully submitting false, inaccurate or incomplete information.





NSW Environment Protection Authority SITE AUDIT STATEMENT (SAS)

Site Audit Statement No.: CHK001/6

Site Auditor (accredited under NSW Contaminated Land Management Act 1997):

Name: Christopher H Kidd

Company: HLA-Envirosciences Pty Limited

Address: 55-65 Grandview Street, Pymble, NSW

Postcode: 2076

Phone: (02) 9988 4422

Fax: (02) 9988 4441

Site Details

ADI St. Marys Property - existing buildings and paved areas scattered about the site.

Address: Forrester Road, St. Marys

Postcode: 2760

Lot and DP Number:

Lot 2 in DP803832

Lot 2 and 3 in DP223888 (part of)

Lot 3 in DP789196 Lot 3 in DP598653 (see attached 7 maps)

Local Government Area:

Penrith and Blacktown

Site Audit requested by:

Name: Mr P Newton

Company: Department of Urban Affairs and

Planning

Address:

Sydney Region West Level 8, Signature Tower 2-10 Wentworth Street Parramatta NSW 2150

Phone: (02) 9895 7142 - Fax: (02) 9895 6270

Name of contact person (if different from above:

Consultancy(ies) who conducted the site investigation(s) and/or remediation:

ADI Limited

Chemical and Explosives Ordnance

Investigations, Remediation and Validation 1990 -

1999

Mackie Martin & Associates

Groundwater Investigations, 1991

Title(s) of Report(s) reviewed:

- 11. Historical Report St Marys Property, ADI Limited, 1996;
- Validation Report for the Western Sector, ADI St Marys Facility, ADI Limited November 1994;
- 13. Validation Report for the North Western Sector of the ADI St Marys Facility, Report No. 498800, ADI Limited 1995;
- Validation Report for the Southern Sector West of the ADI St Marys Property, Report No. 498810, ADI Limited 1996;

- Validation Report for the Southern Sector East of the St Marys Property, Report No. 498810, ADI Limited 1996;
- Validation Report for the Northern Sector of the ADI St Marys Property, Report No. 498820, ADI Limited 1996;
- 17. Validation Report for the Cental Sector East of the ADI St Marys Property, Report No. 498840, ADI Limited 1997;
- 18. Validation Report for the Central Sector West of the ADI St Marys Property, Report No. 498840, ADI Limited 1996;
- 19. Validation Report for the North Eastern Sector of the ADI St Marys Property, Report No. 498850, ADI Limited 1996;
- QA/Verification Survey Results, ADI St Marys Property, Report No. PG980323da ADI Limited, 1999.

Other Information reviewed:

- Site Investigation Report of St Marys Facility Ammunition and Missiles Division, Volume 4 – Discussions and Conclusions, ADI, June 1991.
- 7. Remediation Action Plan for the Northern Sector, ADI St Marys Facility, Report No. 498820, ADI Limited 1996;
- Remediation Action Plan for Central Eastern Sector, ADI St Marys Facility, Report No. 498840, ADI Limited 1996;
- Remediation Action Plan for the Eastern Sector of the ADI St Marys Property, Report No. 498830, ADI Limited 1996;
- 10. Stage I Decontamination Audit, ADI St Marys CMPS&F, 1997.

Summary Site Audit Report Title:

Stage 2 Decontamination Audit Report for ADI Site, St Marys.

I have completed a site audit (as defined in the Contaminated Land Management Act 1997) and reviewed the reports and information referred to above with due regard to relevant laws and guidelines. I certify that the site (tick all appropriate boxes)

a) is	suit	able for the following use(s):
•	—	-residential, including substantial vegetable garden and poultry; على المراكب
	a	residential, including substantial vegetable garden, excluding poultry; , , , , , ,
	9	residential with accessible soil, including garden (minimal home grown produce contributing less than 10% fruit and vegetable intake), excluding poultry;
	Q	residential with minimal opportunity for soil access including units;
	9	-dey-care centre, preschool, primary school;
		secondary school; nW
		park, recreational open space, playing field; // park, recreational open space, playing field;
	1	commercial/industrial use;
	1	Other – May continue to be used for existing commercial use and carparks, but underlying soils need to be tested for chemical and ordnance contamination after demolition.

subject to

✓ Conditions

- Soils under existing buildings, car parks, roads and the concrete stockpile shall be tested for ordnance and/or chemical contamination when these facilities are removed; site audits statements for these areas will also be required.
- 2. An appropriate management plan, including procedures for the safe handling and disposal of any items of ordnance that may be found during earthworks, should be lodged prior to the commencement of development earthworks. This plan should be similar to the "Remnant Contamination Management Plan" submitted by ADI (see Appendix E of the Site Audit Report).

		Name of the Control o		1.4
(b) is not suitable for any	- beneficial-use-	due to risk of hai	'm-trom-contaminatio i	· June
The National Control of the Control of the State of the S		The state of the s		
بر (comments): اباله (comments) اباله ال	\sim	Januari Maria da Kasarta		£

I am accredited by the NSW Environment Protection Authority under the Contaminated Land Management Act, 1997 as a Site Auditor (Accreditation No. 9813).

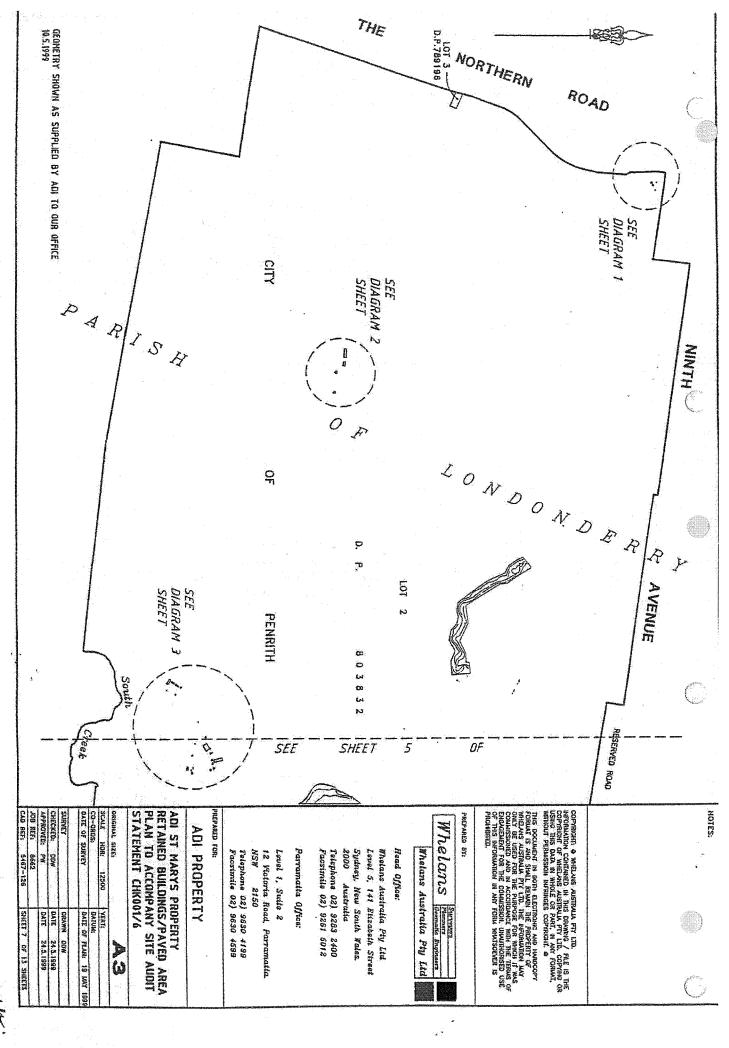
I Certify that:

- (a) I have personally examined and am familiar with the information contained in this statement, including the reports and information referred to in this statement, and
- (b) this statement is to the best of my knowledge, true, accurate and complete, and
- (c) on the basis of my inquiries made to those individuals immediately responsible for making the reports, and obtaining the information, referred to in this statement, those reports and that information are, to the best of my knowledge, true, accurate and complete.

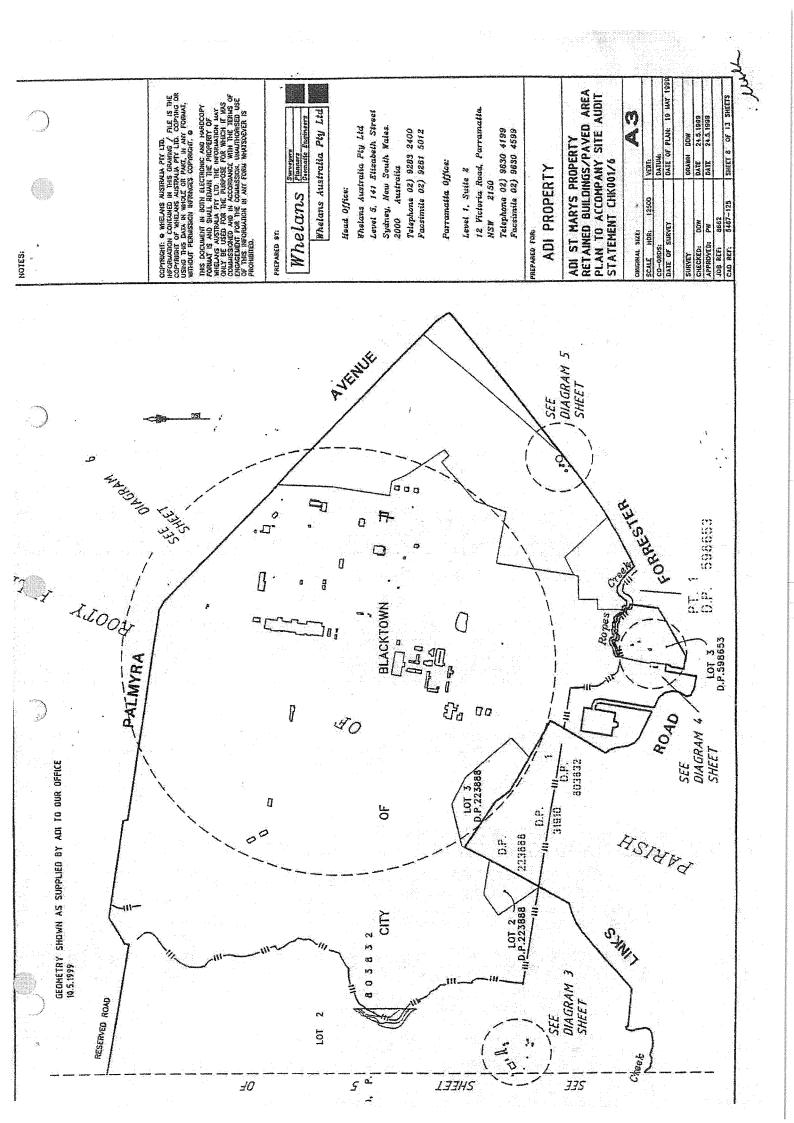
I am aware that there are penalties for wilfully submitting false, inaccurate or incomplete information.

Signed:

6-5



guer.



SUBSTATION DIAGRAM 1 WATER TANKS CONCRETE BUILDING

NOTES:

CONCRETE BUILDING	SUBSTATION	WATERLANK	WATERIANK	X.	<u>2</u>	CARETAKERS SHED	₹
274588 274590 274590 274590	27462 27462 27463 27463	27460 27460 27459 27459	27458 27458 27459 27459	2222 22324 23242 23242 6422	27550 27548 27548 27550	27553 27553 27554 27554	27564 27563 27563
8 1267987 0 1267987 0 1267985 8 1267985	5 1267979 6 1267983 1 1267982 0 1267978	6 1267968 3 1267964 8 1267968 2 1267972	1267965 6 1267960 1 1267957 4 1267960	5 1266407 5 1266410 6 1266422 6 1266419	7 1266403 7 1266407 8 1266416 8 1266413	2 1266368 7 1266377 6 1266373 1 1266364	2 1266357 5 1266360 7 1266367

COORDINATES ARE APPROXIMATE ONLY

275645 1266364

GEGMETRY SHOWN AS SUPPLIED BY AD TO OUR OFFICE 10.5.1999

THIS DOCUMENT IN BOTH ELECTRONIC AND INABDOOPT CHANK! IS NO SHALL BEALNIN THE ROPERTY OF WHELANS AUSTRALLS FIY LTD. THE INFORMATION MAY CONVESSIONED FOR THE PURPOSE FOR WHICH IT WAS CONMISSIONED AND IN ACCORDINGE WITH THE TERMS OF ENGAGEMENT FOR THE COMMISSION UMULHORISED USE FOR THE INFORMATION IN ART FORM INMUSERIES IS PROVIDED.

Whelans Paners PREPARED BY:

Whelans Australia Pty Ltd

Whelans Australia Ply Lid Head Office:

Lauel 5, 141 Elizabeth Street Sydney, New South Wales. Australia 2000

Telephone 02) 9283 2400 Facsimile 02) 9261 5012

Parramatta Office:

IZ Viotoria Road, Parramatla. NSW 2150 Level 1, Suits 2

Telephone 02) 9630 4199 Facsimile 02) 9630 4599

ADI ST MARYS PROPERTY RETAINED BUILDINGS/PAVED AREA PLAN TO ACCOMPANY SITE AUDIT STATEMENT CHKOOL/6 ADI PROPERTY

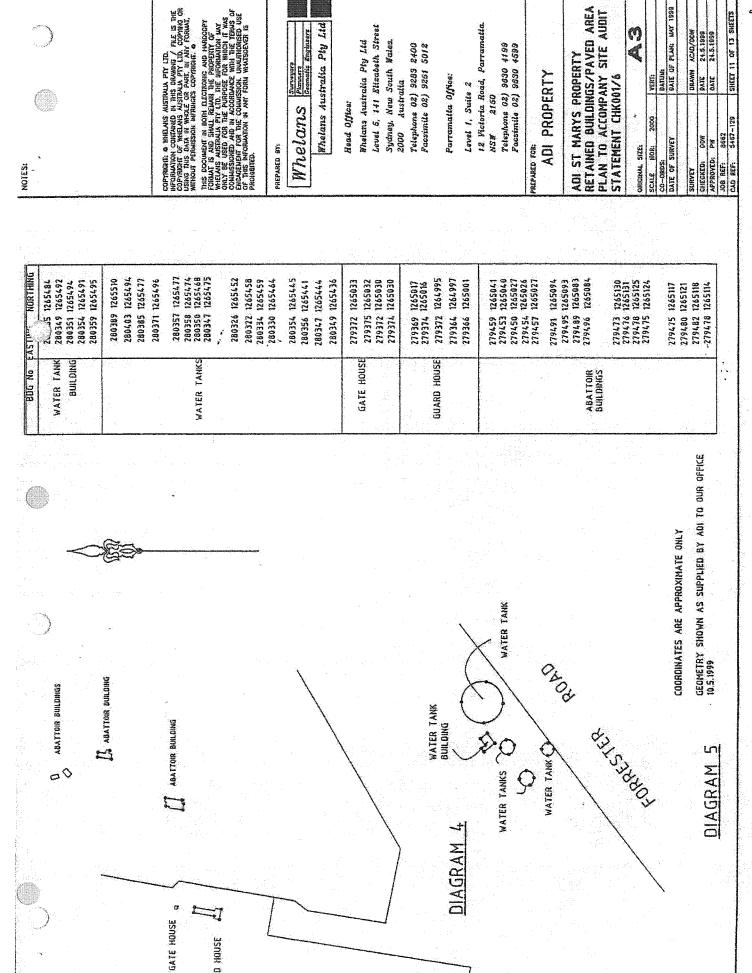
SCALE HG	HOA: 2000	YERT:
CO-ORDS:		natau:
DATE OF SURVEY	AVEY	DATE OF PLANE MAY 1999
SURYEY		DRAWIN DOW
CHECKED:	MQ0	DATE 24.5.1999
APPROYED	ž	DATE 24.5.1999
JOB REF:	8862	
. 10 OEC.	5467-127	SHELL G OF 13 SHEETS

DIAGRAM 2

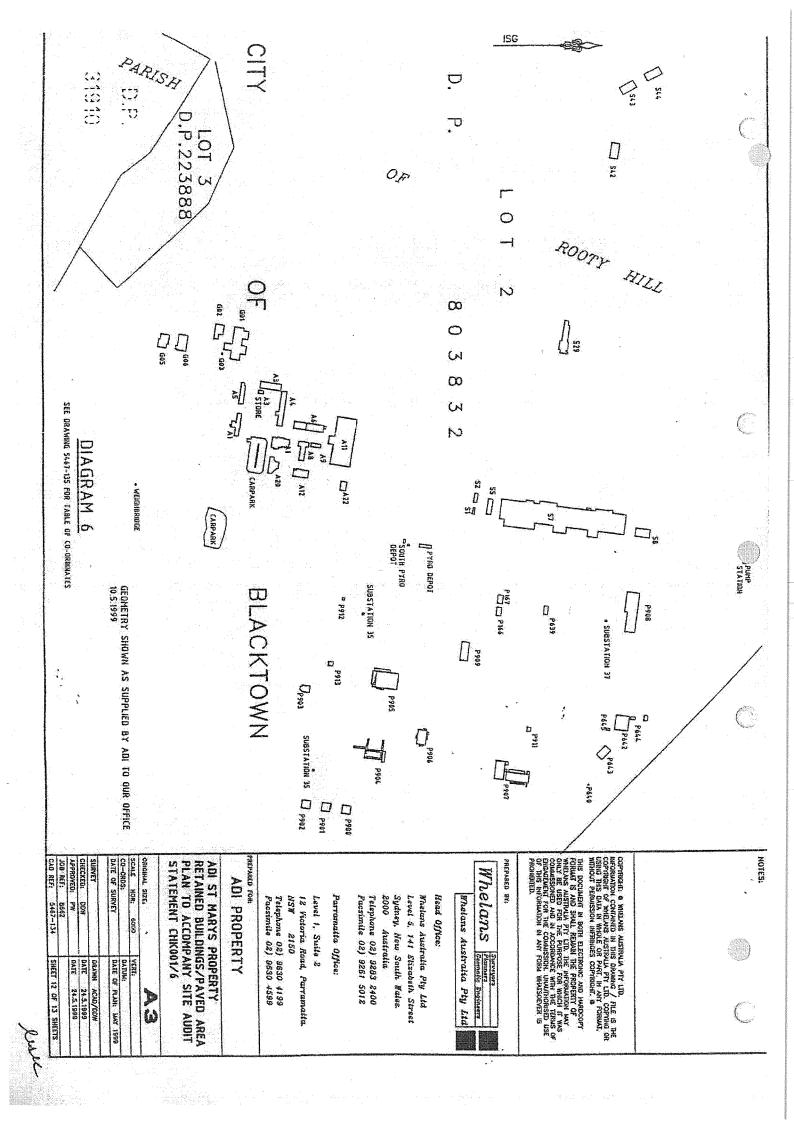
[‡]Q7

CARETAKERS SHED


					, -									i i i i i i i i i i i i i i i i i i i
			COPPORTE O WIGHTH PTI LID. COPPORTE O WIGHTH PTI LID. COPPORTE OF WIGHTH OF WI	COMESSORIED, AND IN ACCORDANCE WITH THE TERMS OF ENGACEMENT FOR THE COMMISSION. UNMANDRIED USE OF THEIR INCOMMISSION. HANSOEVER IS PROHIBITED.	Surveyors Plannars Geomatic Engineers Strailia Pty Lia	hos: Austraba Pby Ltd 141 Elizadeth Straet	outh Males. ia 1283 2400 1261 5012	Š	2 1d, Parramatta.	9630 4199 9630 4599	>_	MARYS PROPPERTY ED BUILDINGS & PAVED AREA TO ACCOMPANY SITE/ STATEMENT CHK001/67 (14/4)	VERT. BATUR. BATUR. BATUR. BATUR.	DATE 24.5.1899 DATE 24.5.1899 SHEET 10 OF 13 SHEETS
		=	I. O WIELMAS AUSTRALIA ON CONTRACE IN THIS O S DATA IN WHOLE OR PA- FRANSSION INTRACES OR UNENT IN BOTH ELECTRO S AND SAML, REALAN THIS AND SAML, REALAN THIS AND SAML, REALAN THIS MATRIAL PT IID. THE	ONED AND IN ACCORDA- FAT FOR THE COMMISSION OF THE PAY FOR	lans Au	Head Office. Theians Australia Pty Ltd Level 6, 141 Flixabeth St	Sydney, New South Fales. 2000 Australia Telephone OZ) 9283 2400 Fassimile OZ) 9261 5012	Parramatta Office:	Leval 1. Suits 2 12 Pictoria Road, NSW 2150	hons 02) mile 02)	ADI PROPERTY		2000	DDW PW 8662 5467128
NOTES			COPPRICATE INFORMATION COPPRICATE INFORMATION THIS DOCU FORMATIS WHELLINS	COMMISSIONED ENCACEMENT OF OF THIS INFOR							PREPARED FOR	ADI ST N RETAINED PLAN TO AUDIT ST	ORIGINAL SIZES SCALE HORS: CD-ORDS: DATE OF SURVEY	SURVET CHECKED: APPROVED: JOB REF: CAD REF:
					W 10	D La TOILET			W09		CONTROL			e i
()	· j	for t	\$ *** ***	3		पृष्ट								4
				** *	G H		THE STATE OF THE S		\$ D					* * * * * * * * * * * * * * * * * * *
NORTHING	651 652 650	665 665 665 665 665 665 665 665 665 665	658 634 632 626	1265658 1265652 1265653		. \		1 2	0 50M					
non Dr.	9 1265648 0 1265651 4 1265652 4 1265650	3 1265658 3 1265661 0 1265662 0 1265659	3 1265658 1 1265634 7 1265632 6 1265632				O SOM							<u> </u>
EA	277529 277530 277524 277524	277513 277513 277520 277520	277453 277511 277527 277527	277536 277536 277546		4								RAM
S C C C C C C C C C C C C C C C C C C C	e 60 ×		702		<u>.</u>		*	◆ POWER						DIAGRAM
	5773 5766 5765 5772	5688 5686 5689 5691	5767 5809 5811 5770	5759 5763 5761	5634 5634 5626	- Charles of the Char								
12	1226	3 126 7 126 6 126	7 126 8 126 0 126 9 126	39 126 37 126 41 126	7 126 7 126 7 126 126	oo								
EASTING	27751 27752 27751 27751	27728 27728 27728 27728	27747 27746 27748 27748	244 244 444	27745 27751 27752 27752									
Bog	TOILET	POWER	Ş	988	CONTROL									٠.
िं	n 4 a a	9009	60 50 50 50 50	<u>ಇಬ್ಲಳ</u>	44000 20021	Hack	⊃ 22 49	g				\$	6X	
NORTHING	126565 126565 126565 126565	126576 126576 126576 126575	12657(12657(12657) 12657(126572 126571 126573 126574	12657, 12657, 12657, 12657,	126567 126567 126567	265 265 265 265 265	265			\$ <		•	
EASTING	1556	77475 77481 77479	277493 277500 277499 277492	277433 277407 277395 277418	277444 277440 277444 277448	277399 277397 277395	n 0000	7736				* \ \		
Bag	<u> 4000</u>	9999		\$ \$		2000	<u> </u>							·
R. LG	55596 55594 55598 55601	55581 55585 55570 55566	25.55 25.55	35535 35542 35527	5552	65565 65563 65568	557							
STING NOR	113 126 111 126 105 126 107 126	106 126 101 126 191 126 196 126	1225 1225 1225 1225 1225 1225 1225 1225	7067 126 7072 126 7094 126		142 12	145 12			-	~	***		MARIO A DI MINISTERIO PORTO
3	2771 2771 2771 2771 2771 2771	x6 2771 2771 2770 2770	×4 2770 2770 2770 2770	x3 2770 2770 2770 2770	1 [- [- [-] -	XS 27.7.2 27.7.2								
r ras:	e service	* * *	* ~ .		· 6		. : : !							,



GUARD HOUSE



		Ž.	*	2	<u> </u>	STORE		æ 3		Å	à		*22	2	NO EA
437 126611	79425 126610 79462 126609 79453 126611	279454 1266162 279455 1266155 279476 1266153 279477 1266183	279380 1266107 279404 1266108 279405 1266143 279387 1266146	279326 1266033 279377 1266025 279357 1266017 279342 1266010	279304 1266037 279262 1266043 279254 1266033 279254 1266033	79291 126608	126607 126607 126608	5 126612 126612	er l	126615	279394 1266191 279435 1266178 279402 1266172 279402 1266172	279398 1266217 279406 1266215 279403 1266194 279394 1266195	279484 1266274 279505 1266270 279503 1266258 279482 1266261	279334 1266254 279340 1266297 279449 1266279 279442 1266279	ASTING NORTHING
	S7	88	SZ29	<u> </u>	-\- \ \ \ \ \ \		, §	 006		G02	\$	PARK/		CAR/ PARK	NO G
TABLE OF CO-ORDINA BUILDINGS AND P	279564 1266923 279611 1266916 279524 1266631 279528 1266631	279614 1266941 279595 1266944 279595 1266944 279600 1266976	12660 12660 12660	278729 1266884 278732 1266903 278696 1266909 278693 1266890	78578 126691 78560 126694 78544 126693 78562 126690	278527 1267007 278511 1266998 278529 1266966 278545 1266974	279174 1265850 279171 1265829 279141 1265838 279144 1265838	279146 1265903 279182 1265897 279177 1265871	1268	79144 12	279203 1266029 279200 1266006 279178 1265991 279126 1266018	22799384 22799384 22799384 2799389 12266089 12266046 12266046	9631 126594 9640 126597 9609 126599	279567 1265996 279556 1265990 2795542 1265953 279567 1265945 279666 1265946	EASTING NORTHING
KE AN	P903	P902	P901	P900	P909	P166	P167	P639	SUB/ ST 37	P908	RAIL/ WAY	S	S2	S	18 E
S LAMED	279973 1266187 279959 1266189 279971 1266170 279957 1266172	555	80251 1266 80232 1266 80229 1266 80248 1266	2222	THE L	79799 126662 79798 126661 79779 126661	79772 12 79770 12 79752 12	279593 1266784 279608 1266782 279608 1266751 279608 1266751	279810 1266872 279814 1266872 279814 1266876 279814 1266876	279750 1266952 279746 1266923 279837 1266917 279840 1266939	279599 1266565 279580 1266465 279575 1266465 279605 1266652	79192 126678 79189 126676 79114 126678 79115 126679	279533 1266570 279511 1266573 279510 1266565 279531 1266562	279525 1266609 279523 1266598 279560 1266592 279561 1266604	EASTING NORTHING
	P8/14		6.	D P640			P907	2064	P905	P904		P9 3	SUBS	TATION 35	8 8
L CAN	280040 280041 280029 280030	80039	28002 28011 28011	280190 280189 280190 280063 280032	00666	280135 1266636 280177 1266631 280174 1266609 280165 1266681	80186 80135 80178	280063 1266452 280096 1266448 280093 1266427 280060 1266431	279967 1266380 279924 1266329 279960 1266327	80105	79763 79757 79758 80136	79910 79902 79903 79913 79913		2000 2000 2000 2000	EASTING NORTHING
	. To.	•				APPROXI		anna Amerikana neo		WEIGH 23	, E		PYRO 27 DEPOT 27	P645 28	8
						COORDINATES ARE APPROXIMATE ONLY				279487 1265773 279484 1265774 279485 1265777 279488 1265777	279619 1266399 279628 1266398 279629 1266402 279619 1266404	279634 1266408 279631 1266408 279631 1266413 279635 1266413	279634 1286465 279630 1266436 279637 1266435 279641 1266464	280059 1266871 280060 1266881 280065 1266880 279799 1266627	EASTING NORTHING
i. PW 8682 5467~135	EX DYLE OL DYL	ORIGINAL SIZE.	ADI ST MARYS PROPERTY RETAINED BUILDINGS/PAVED AREA PLAN TO ACCOMPANY SITE AUDIT STATEMENT CHK001/6	ADI PROPERTY	Level 1, Suite 2 12 Victoria Road, Parramatta. NSW 2150 Talophone 02) 9630 4199 Forstrill 021 9630 4599	Factimite 02) 9261 5012 Parramatha Office:	Level 5, 141 Elizabeth Street Sydney, New South Water. 2000 Australia Telephone 02) 8283 2400		Whelans Communic Inches	PREPARED BY:	THIS DOCUMENT IN BOTH ELEGRANG AND HARDODPY FORMAT IS AND SHALL REBUNN THE PROPERTY OF SHALL REBUNN THE PROPERTY OF SHALL REBUNN THE PROPERTY OF SHALL RESED FOR THE PURPOSE FOR WHICH IT WAS COLUMN THE WAS OFFICE AND SHALL REBUNN THE PURPOSETY OF SHALL RESED FOR THE PURPOSE FOR THIS WAS COLUMN TO THE	COPPROST: 6 WHELMS AUSTRALA FTY LTD. WIFORMATION CONTANED IN THIS DRAWNG / FILE IS THE COPPRIGHT OF WHELMS AUSTRALA FTY LTD. COPPING OR USING THIS JOAN IN WHOLE OR PART IN MAY FORMAT, WITHOUT PERMISSION INFRINCES COPPRIGHT. 9			



NSW Environment Protection Authority

SITE AUDIT STATEMENT (SAS)

Site Audit Statement No.: CHK001/7

Site auditor (accredited under NSW Contaminated Land Management Act 1997):

Name: Christopher H Kidd Company: HLA-Envirosciences Pty Limited

Address: 55-65 Grandview Street, Pymble, NSW Postcode: 2076

Phone: (02) 9988 4422

Fax: (02) 9988 4441

Site Details

ADI St. Marys Property - Concrete Stockpile

Address: Forrester Road, St. Marys

Postcode: 2760

Lot and DP Number:

Lot 2 in DP803832 (part of)

(see attached map)

Local Government Area:

Penrith and Blacktown

Site Audit requested by:

Name: Mr P Newton

Company: Department of Urban Affairs and

Planning

Address:

Sydney Region West Level 8, Signature Tower 2-10 Wentworth Street

Parramatta NSW 2150

Phone: (02) 9895 7142 - Fax: (02) 9895 6270

Name of contact person (if different from above:

Consultancy(ies) who conducted the site investigation(s) and/or remediation:

ADI Limited

Chemical and Explosives Ordnance

Investigations, Remediation and Validation 1990-


1999

Mackie Martin & Associates

Groundwater Investigations, 1991

Title(s) of Report(s) reviewed:

- 4. Historical Report St Marys Property, ADI Limited, 1996;
- Validation Report for the Central Sector West of the ADI St Marys Property, Report No. 498840, ADI Limited 1996;
- QA/Verification Survey Results, ADI St Marys Property, Report No. PG980323da ADI Limited, 1999.



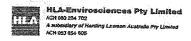
Other Information reviewed:

- Site Investigation Report of St Marys Facility Ammunition and Missiles Division, Volume 4 - Discussions and Conclusions, ADI, June 1991.
- Stage I Decontamination Audit, ADI St Marys CMPS&F, 1997.

Summary Site Audit Report Title:

Stage 2 Decontamination Audit Report for ADI Site, St Marys.

	s suitable for the following use(s):
	 residential, including substantial vegetable garden and poultry; residential, including substantial vegetable garden, excluding poultry;
	residential, including substantial vegetable garden, excluding pounty, residential with accessible soil, including garden (minimal home grown produce
	contributing less than 10% fruit and vogotable intake), excluding poultry;
	residential with minimal opportunity for soil access including units;
7	dayeare centre, preschool, primary school;
-	Sesondary school;
and the second of the second	— park, recreational open-space, playing field;
	The Commence of the Commence o
V	
subject t	0
~``√	
1	On removal of all or part of the stockpile the underlying ground should be tested fo both chemical and ordnance contamination. The testing should follow similar methods and levels of quality assurance as other parts of the ADI St Marys site. Appropriate remediation and validation should be performed (if necessary) the work reviewed by a site auttor.
3	Appropriate management plan including procedures for the safe handling and disposal of any items of explosive ordnance, shall be in place before development earthworks commences and shall remain in place to cover any excavation on the site during its ongoing use. This plan should be similar to the "Remnant Contamination Management Plan" submitted by ADI (see Appendix E of the Site
	Audit Report).
4	The final surface of any earthworks in areas which are to be used for active recreational land uses, e.g. sports grounds, school grounds and picnic areas, or low density residential use, should, on completion of the earthworks, be surveyed with a metal detector by appropriately qualified and experienced personnel and the work reviewed by an independent site auditor.
40) is n	ot suitable for any beneficial use due to risk of harm from contamination-
	et suitable for any beneficial use due to risk of harm from contamination l-(comments):



I am accredited by the NSW Environment Protection Authority under the Contaminated Land Management Act, 1997 as a Site Auditor (Accreditation No. 9813).

I Certify that:

- (g) I have personally examined and am familiar with the information contained in this statement, including the reports and information referred to in this statement, and
- (h) this statement is to the best of my knowledge, true, accurate and complete, and
- (i) on the basis of my inquiries made to those individuals immediately responsible for making the reports, and obtaining the information, referred to in this statement, those reports and that information are, to the best of my knowledge, true, accurate and complete.

· I am aware that there are penalties for wilfully submitting false, inaccurate or incomplete information.

Signed:

